Montana State University



MSU Tomorrow – A CAMPUS PLAN FOR THE FUTURE




Long Range Campus Development Plan 2007



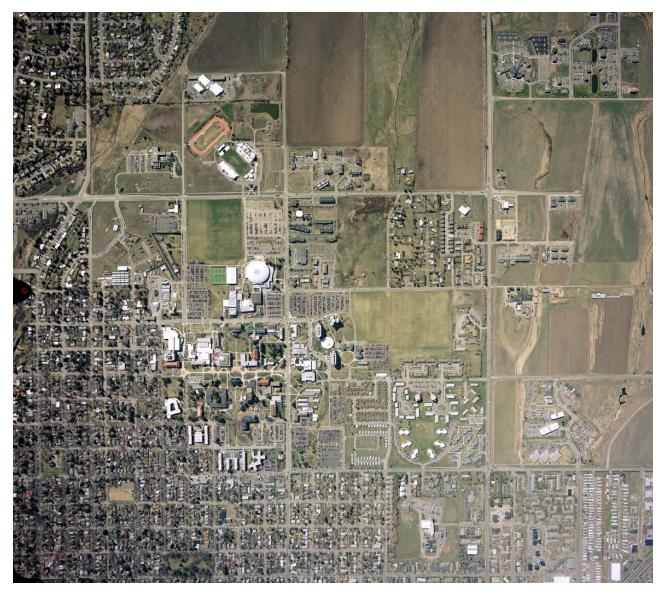


CASS GILBERT PLAN 1917





CURRENT AERIAL





GOVERNING PRINCIPLES

- 1. Promote MSU's commitment to a contemporary mission of the Land Grant Institution through the physical integration of teaching, research, and outreach.
- 2. Coordinate College and Departmental visions and physical developments with the strategic vision of the University.
- 3. Recognize the critical relationship of the physical environment to excellence in teaching, learning, research, public relations, and quality of life.
- 4. Develop the physical environment of the University through collaborative relationships with the larger community.
- 5. Build on our unique heritage, sense of place, and strategic vision of the future as a model of planning and design excellence.
- 6. Develop campus environment that enhances the personal experience of the University community through a spatial network which promotes human interaction.
- 7. Be exemplary stewards of our physical resources.
- 8. Continue a comprehensive approach to campus planning to guide the University's future development.



GOALS OF THE PLAN

- Land Use
- Architecture
- Open Space
- Landscape
- Circulation

- Parking
- Housing
- Research
- Signage
- Sustainability

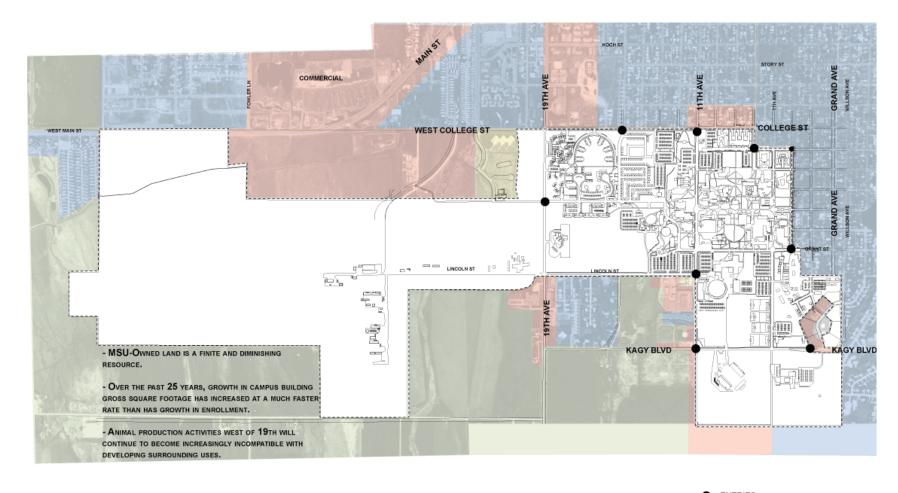




Existing
DRAWING 14

Historic campus core.





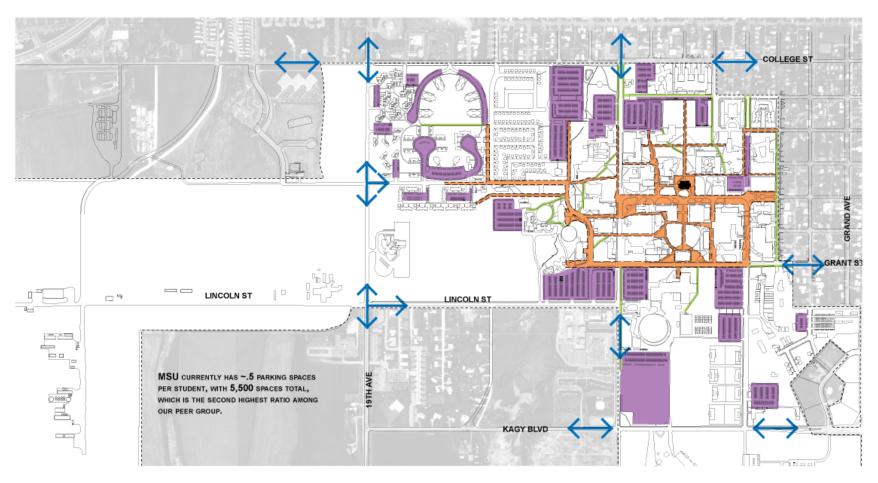
EXISTING CONTEXT

SCALE: 1:1000

y 250′ 5<u>00′</u> 1000′







PEDESTRIAN CIRCULATION VEHICULAR PARKING

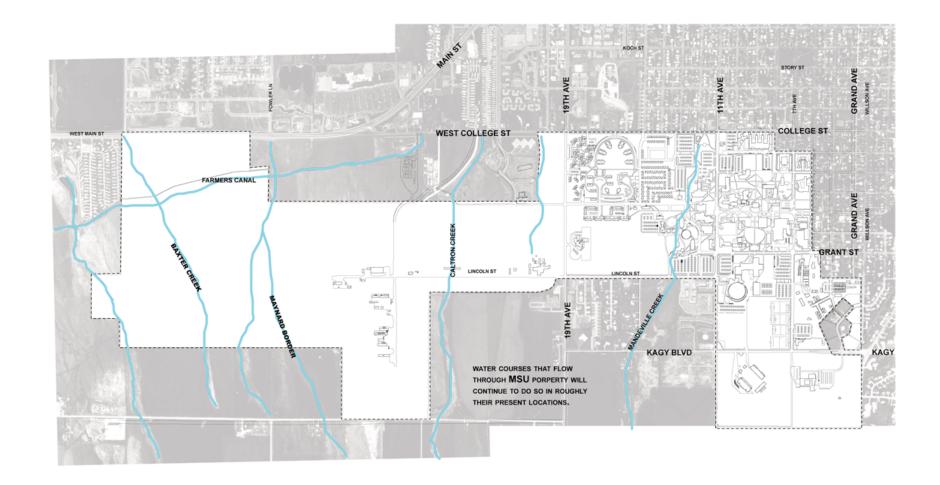










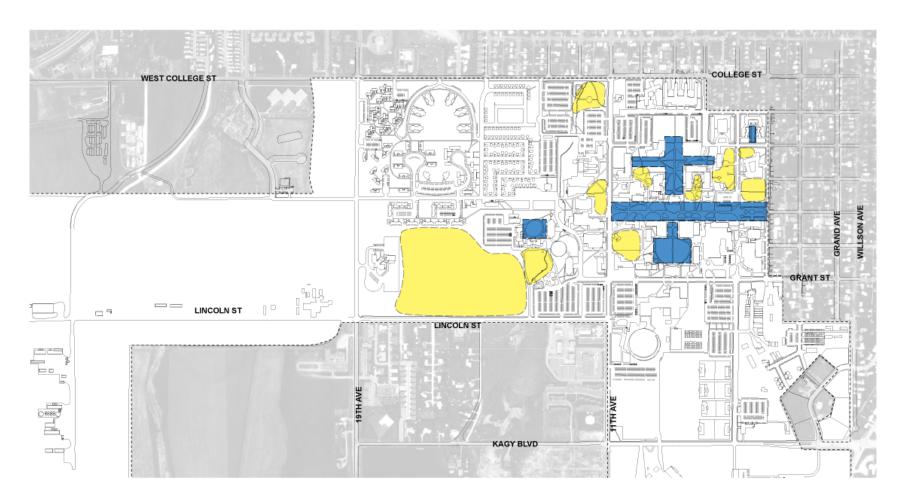


WATER COURSES

SCALE: 1:1000

0' 250' 500' 1000'





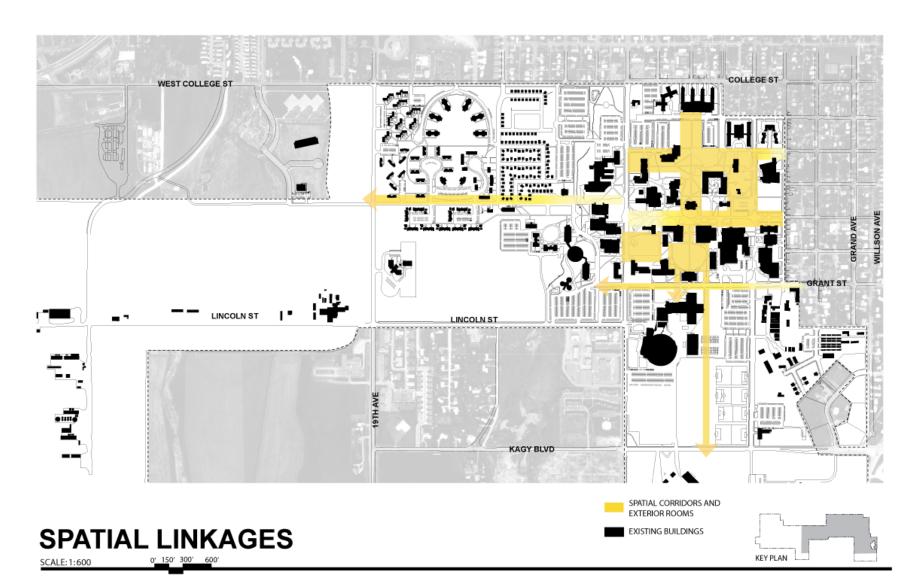
SIGNIFICANT INFORMAL OPEN SPACE



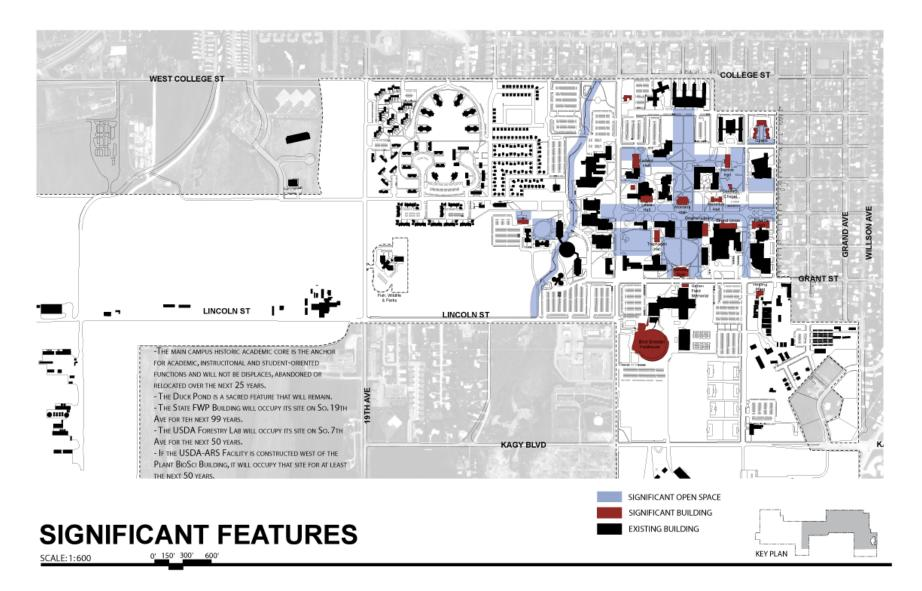
















EXPENDABLE BUILDINGS

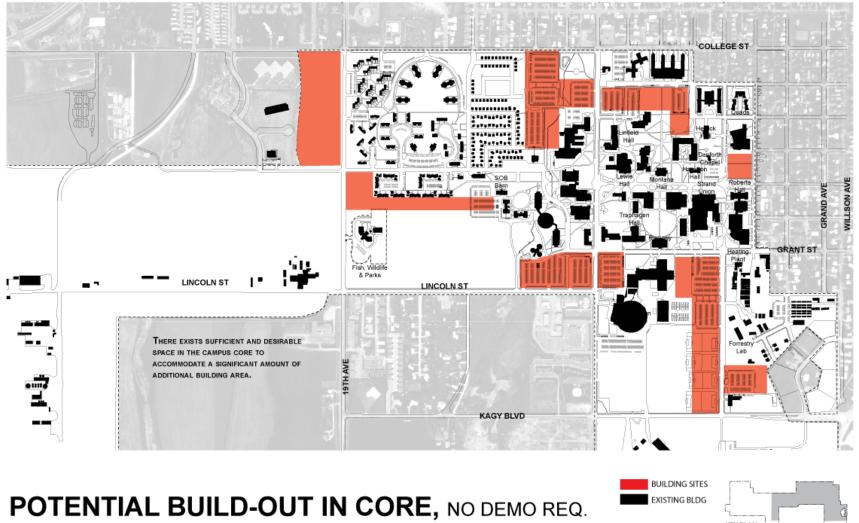




EXISTING BUILDINGS

EXPENDABLE BUILDINGS



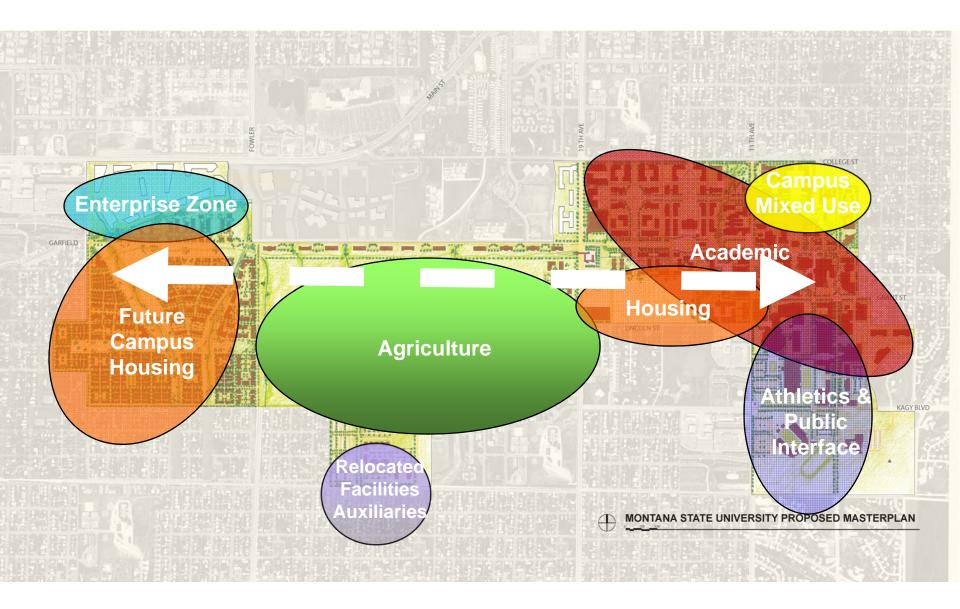




SCALE: 1:600



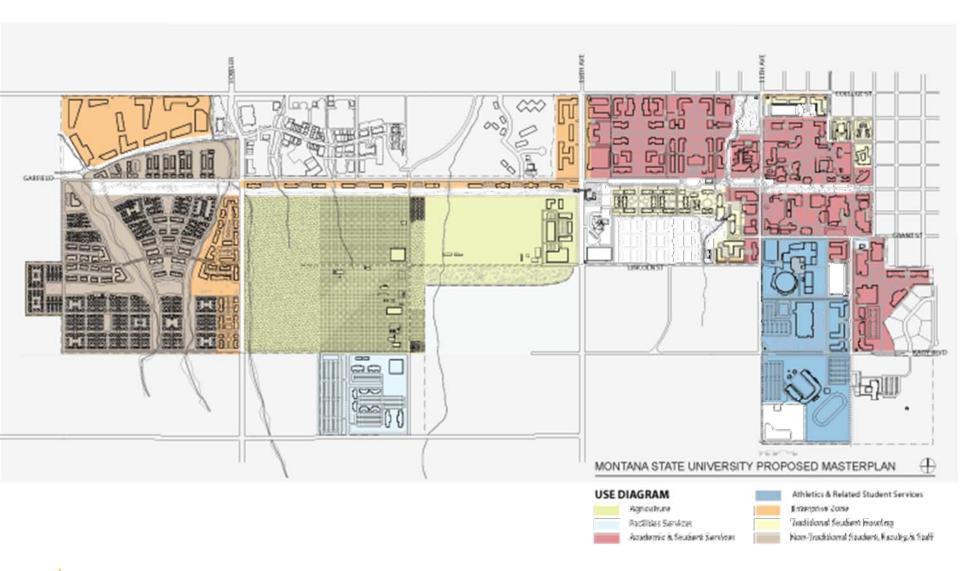






THE PLAN GARFIELD MONTANA STATE UNIVERSITY PROPOSED MASTERPLAN 75 Year Plan













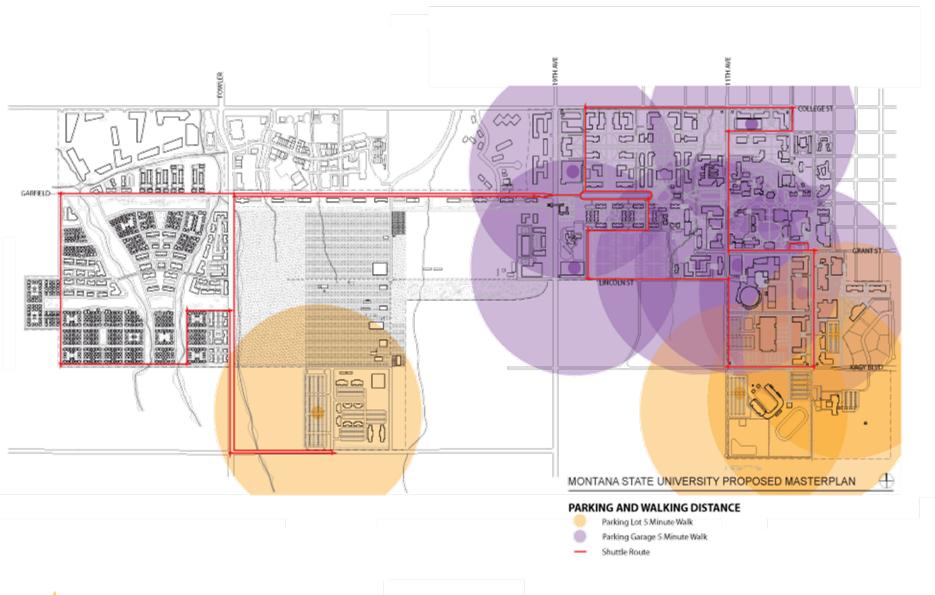




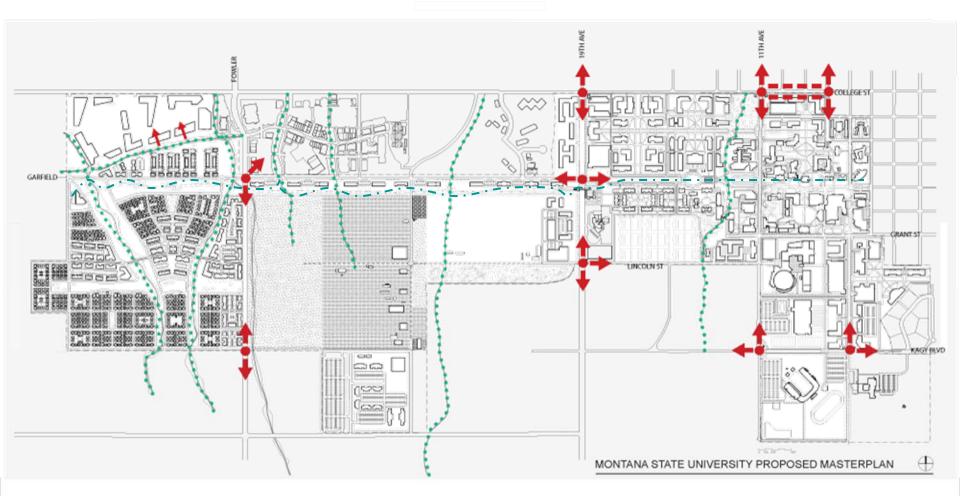
Special Spaces

Pedestrian Circulation







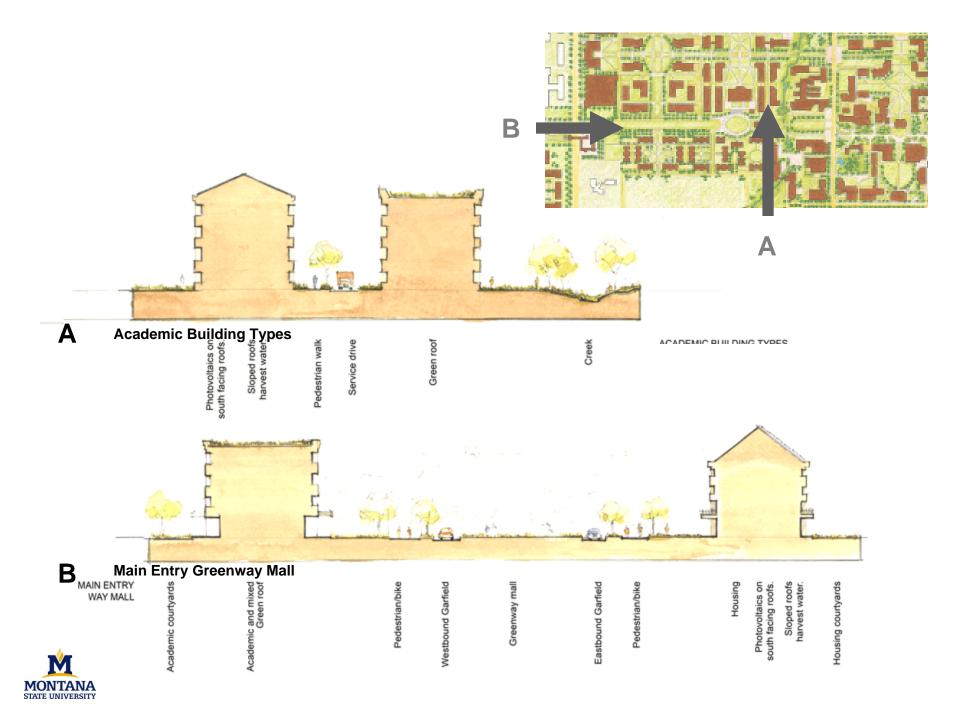


COMMUNITY LINKAGE DIAGRAM



Linkage Zone Community Linkages Trails






















19th Street gateway and pedestrian bridge.



































DRAWING 6

Mandeville Creek terrace.



The Plan





MONTANA STATE UNIVERSITY PROPOSED MASTERPLAN

75 Year Plan



10 YEAR PLAN GARFIELD" LINCOLN ST KAGY BLVD laa MONTANA STATE UNIVERSITY PROPOSED MASTERPLAN



Existing Builidi
New Building



25 YEAR PLAN GARFIELD. GRANTST LINCOLN ST KAGY BLVD MONTANA STATE UNIVERSITY PROPOSED MASTERPLAN

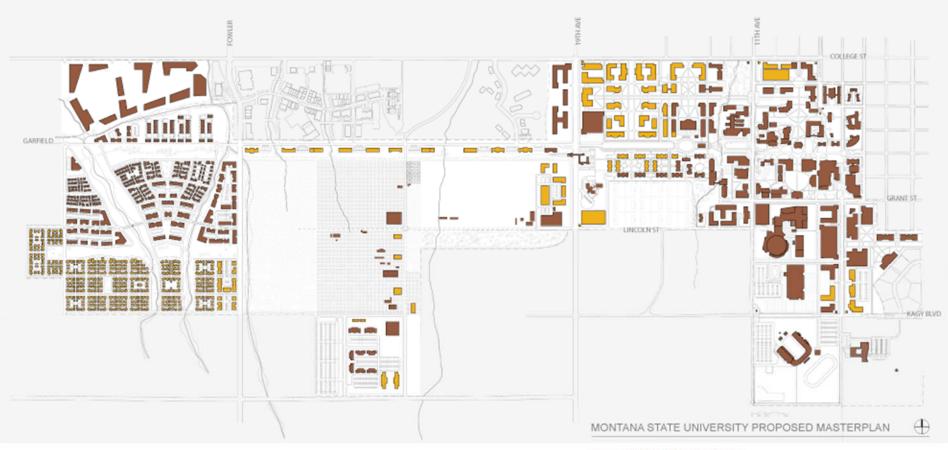
25 YEAR PROJECTED BUILD OUT

Existing Building

New Building



75 YEAR PLAN



FINAL PROJECTED BUILD OUT

Existing Building

New Building



THANK YOU

www.montana.edu/msutomorrow

